

Adams

Assessor's Plat-Book for

Jefferson


Township, No.

NAME OF OWNER.	Number of Ac.	DESCRIPTION.	Section	Township	Range	Acres	Value of Land.	Value of Improvements.	Value of Land and Improvements.
Baker W. C.	1	NE	3	25	101	07	3530	550	4100
" "	2	NE	3	25	15	80	2720		2720
" "		<del>NE</del>	<del>3</del>	<del>25</del>	<del>15</del>	<del>80</del>			
" "		SE	3	25	18	40	1400		1400
Debolt David S.	3	SE				80	2800	500	3300
" "	4	SE				40	1400		1400
" "	5	SE				40	1300	300	1600
Egley Saml S.	6	SE				40	1310		1310
Hawk Abel J.	7	SE				40	1800	50	1850
Huston Thomas	8	SE				40	1300	50	1350
Ireland John W. Mfg. Co.	9	SE				40	<del>1300</del>	<del>50</del>	<del>1350</del>
Kubon Fred	10	SE				79 83	2770	600	3370
Lankford Cyrus	11	SW				80	2640	350	2990

## SECTION No. 3

Congressional Township No. 25, R. 15

SCALE: Forty rods to an inch, or ten rods to a space, Congress Lands, which is one mile square for a section.  
 Number of acres in this section, according to the United States Survey.



Adams

Township, No.

Assessor's Plat-Book for

Jefferson

NAME OF OWNER.

Number of Acres

DESCRIPTION.

Acres  
Taxes  
Improvements  
Value of Land  
Value of Improvements  
Value of Land and Improvements

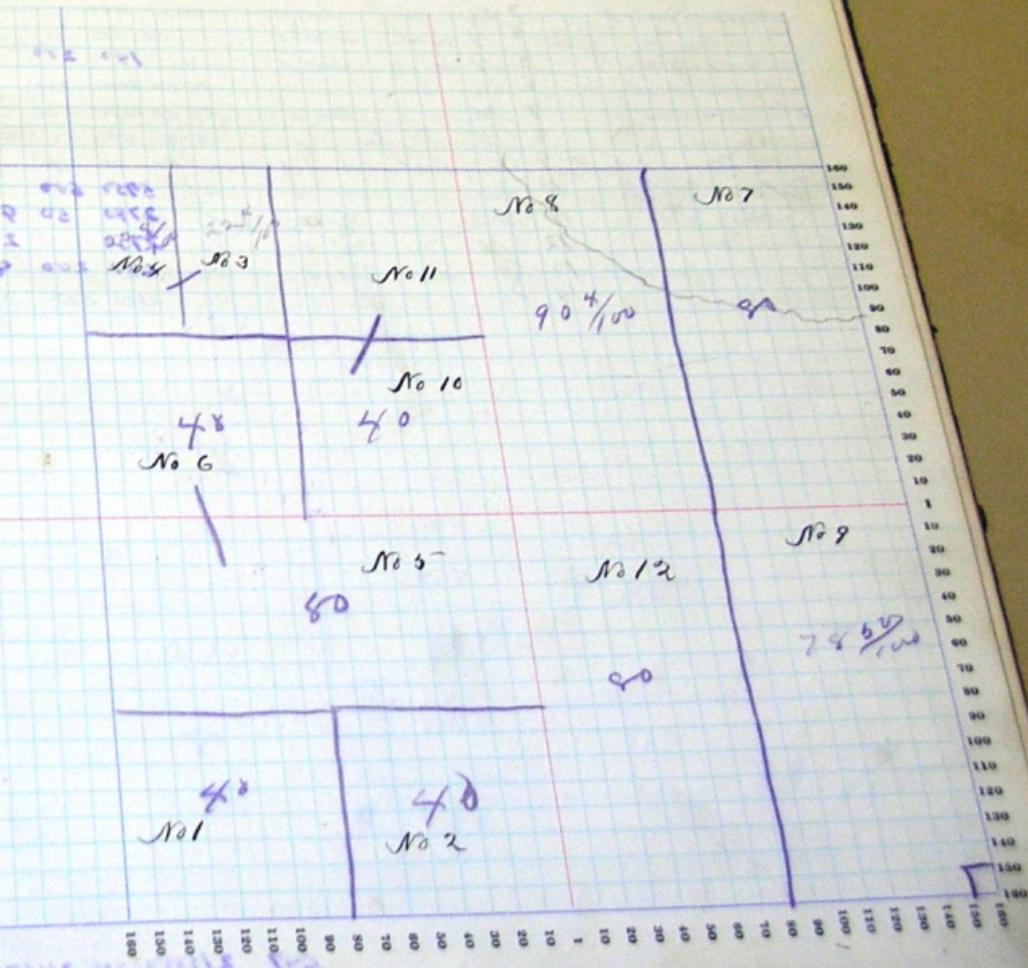
NAME OF OWNER.	Number of Acres	DESCRIPTION.	Acres	Taxes	Improvements	Value of Land	Value of Improvements	Value of Land and Improvements
	1	Sec	4	25	10	1810		1810
2 Baker W. C.	2	Sec	4	48		1380	830	1680
3 Baker E. H.	3	Qt 1/2	4	22	04	760	450	1210
4 Caffee John	7	Qt NW	4	22	08	770		770
" "	5	1/2	4	80		2780	530	3330
5 Wood E. D.	6	1/2	4	40		1400		1400
" "	6	Sec	4	80		2780	500	3280
7 Hunt W. C.	7	Sp	4	46	22	1570	400	1970
8 Johnson W. T.	8	Qt NW	4	22	42	760		760
" "		Qt 1/2	4	22	50	770		770
" "		Qt 1/2	4	78	50	2740	700	3440
9 Robert John	9	Sp	4	40		1390	500	1890
10 Smith W. W.	10	Sec	4	43	96	1480		1480
" "	11	Qt 1/2	4	80		2770	400	3170
12 Sage John H.	12	1/2	4					

55672 22630 3500 26930

## SECTION No. 4

Congressional Township No. 25, R. 15

SCALE: Forty rods to an inch, or ten rods to a space, Congress Land, which is one mile square for a section.  
 Number of acres in this section, according to the United States Survey.



Adams

Township, No.

Assessor's Plat-Book for

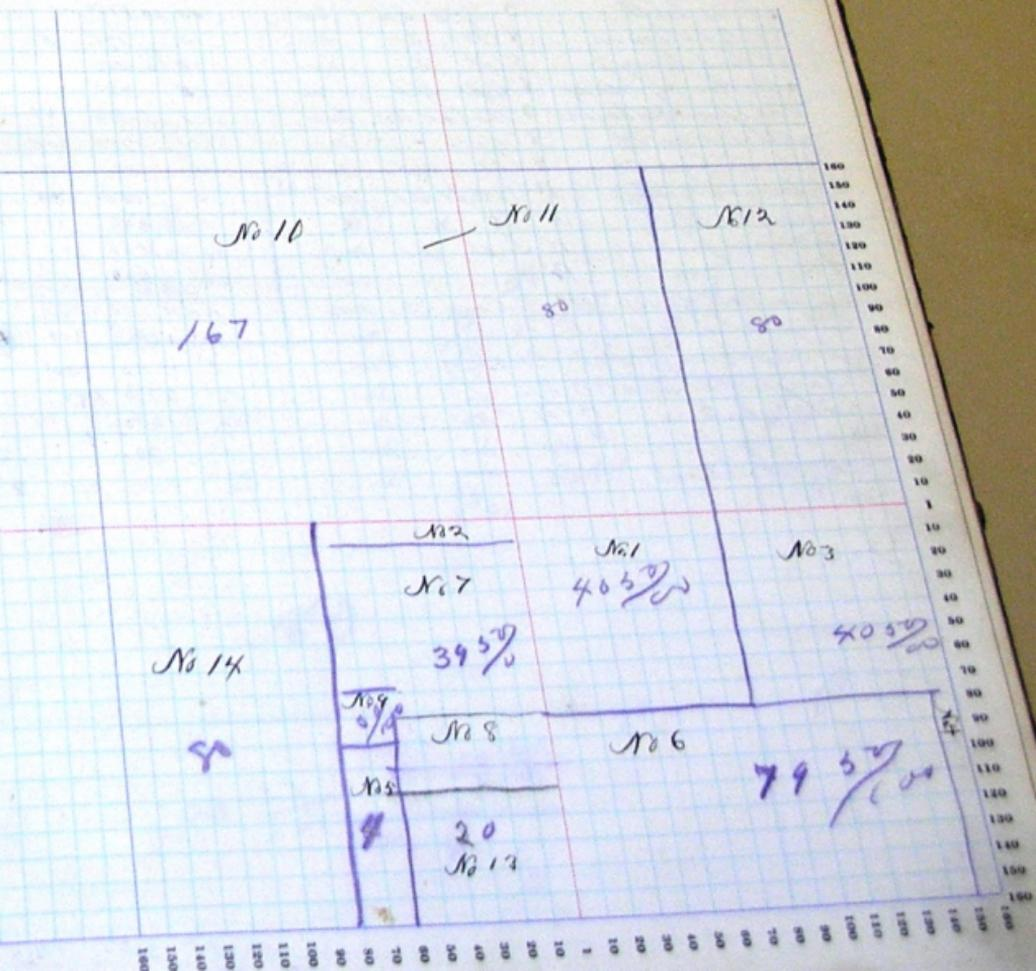
Jefferson

NAME OF OWNERS	Number of Pts.	DESCRIPTION.	Section	Township	Range	Acres	Market Value of Land	Value of Improvements	Value of Land and Improvements
							1260	400	1660
S. Rollenbaugh et al.	1	W/4	Se.	5	20	15	40	10	10
" "	2	W/4	Sw.	5			40	1260	1260
S. Baker Daniel	3	E/4 NW	Se.	5			50	10	10
" "	4	W/4 side	se	5			4	140	200
" "	5	W/4	Sw.	5			79	50	2600
" Bedle Lydia	6	E/4 Sw.		5			59	50	1290
S. Evans Wesley	7	W/4	Nw.	5			18	50	480
S. W. Murrell J.	8	W/4 S/4 Sw.		5			50	15	75
" "	9	W/4 S/4 Sw.	Sw.	5			167	5750	600
Wm. Daniel Scott	10	W/4		5			80	2740	50
Public Mary J.	11	W/4	Nw.	5			80	2750	2750
" "	12	E/4	Nw.	5			20	640	200
Paar John M.	13	W/4 Sw.	Sw.	5			80	2600	550
Raymond Lydia R.	14	W/4	Sw.	5					3150

SECTION No. 5

Congressional Township No. 25, R. 13

SCALE: Forty rods to an inch, or ten rods to a space, Congress Land, which is one mile square for a section  
Number of acres in this section, according to the United States Survey.



Adams

Township, No. 2

Assessor's Plat-Book for Jefferson

NAMES OF OWNERS	Number of Plots	DESCRIPTION	Acres	Taxes	Improvements	Value of Land	Value of Improvements	Value of Total and Unimproved
1 Cory John & Helen	1	N 1/2 E 1/2 NW	6 25/32	40		1390	400	1790
2 " " "	2	NW NW		40		1380		1380
3 " " "	3	SE SE		39		1380	250	1630
4 " " "	4	NW NW		40		1860		1860
5 " " "	5	E 1/2 S 1/2 NW		40		1270	200	1470
6 " " "	6	N 1/2 NW		80		2770	500	3270
7 " " "	7	N 1/2 NW		50		2760	200	2960
8 " " "	8	SE NW		40		1390		1390
9 " " "	9	SE NW		42		1450	200	1650
10 " " "	10	N 1/2 S 1/2 SW		50		1390		1390
11 " " "	11	S 1/2 E 1/2 SW		40		1380	650	1830
12 " " "	12	SW NW		40		1390	450	1840
13 " " "	13	SW SW		40		1530	500	1830
14 " " "	14	NW SW		40		280	500	1780

SECTION No. 6

Congressional Township No. 8, R. 15

SCALE: Forty rods to an inch, or ten rods to a space, Congress Land, which is one mile square for a section  
Number of acres in this section, according to the United States Survey.

